Stage 1-2 Archaeological Assessment 2220 Stanley Avenue, Niagara Falls

Part of Lot 18, Geographic Township of Stamford, Historical County of Welland, now the Regional Municipality of Niagara

Submitted to:

New Castle Communities 1725 Third Street Louth St. Catharines, Ontario, L2R 6P9

and

Ontario's Ministry of Citizenship and Multiculturalism

Submitted by:



196 Westheights Drive, Kitchener, Ontario, N2N 1J9 Mobile/Office: 519-744-7018 E-mail: <u>garth@golden.net</u> Web: <u>www.detritusconsulting.ca</u>

> Licensee: Michael Pitul License Number: P462 PIF Number: P462-0295-2024 CP Number: 2024-048

ORIGINAL REPORT

September 26, 2024

Executive Summary

Detritus Consulting Ltd. ('Detritus') was retained by Christopher Adams of Newcastle Communities (the 'Proponent') to conduct a Stage 1-2 archaeological assessment on part of Lot 18, in the Geographic Township of Stamford, within the Historical County of Welland, which is now the Regional Municipality of Niagara, Ontario (Figure 1). This assessment was undertaken in advance of future development on the property at 2220 Stanley Avenue, Niagara Falls and the development will span the entire property (the 'Study Area;' Figure 4).

This assessment was triggered by the Provincial Policy Statement ('PPS') that is informed by the *Planning Act* (Government of Ontario, 1990a), which states that decisions affecting planning matters must be consistent with the policies outlined in the larger *Ontario Heritage Act* (Government of Ontario, 1990b). According to Section 2.6.2 of the PPS, "development and site alteration shall not be permitted on lands containing archaeological resources or areas of archaeological potential unless significant archaeological resources have been conserved." To meet this condition, a Stage 1-2 assessment was conducted as part of the application phase of development under archaeological consulting license P462 issued to Mr. Michael Pitul by the Ministry of Citizenship and Multiculturalism ('MCM') and adheres to the archaeological license report requirements under subsection 65 (1) of the *Ontario Heritage Act* (Government of Ontario, 1990b) and the MCM's *Standards and Guidelines for Consultant Archaeologists* ('*Standards and Guidelines*'; Government of Ontario, 2011).

The Study Area comprises an irregular-shaped parcel that fronts onto Stanley Road and measures approximately 0.3 hectares ('ha'). The Study Area is bound by Stanley Avenue to the west, a hydro corridor to the north, and residential properties to the south and east. At the time of assessment, the Study Area included a single residential property fronting on Stanley Avenue, featuring manicured lawns with scattered trees, an asphalt driveway, concrete parking area, and house with attached wooden deck. (Figure 3).

The Stage 1 background research indicated that portions of the Study Area exhibited moderate to high potential for the identification and recovery of archaeological resources. This research also indicated that the Study Area is located within an area of archaeological potential, as indicated by the *Niagara Region Archaeological Management Plan* (Niagara Region, 2023). Therefore, a Stage 2 Property Assessment was recommended for the Study Area.

The subsequent Stage 2 field assessment of the Study Area was conducted on July 4th, 2024. This investigation began with a property inspection, conducted according to Section 2.1.8, which is informed by Section 1.2 of the *Standards and Guidelines* (Government of Ontario, 2011). The inspection revealed that the asphalt driveway, concrete parking area, and house with attached wooden deck retained no, or low, archaeological potential based on the identification of extensive and deep land alteration that has severely damaged the integrity of archaeological resources as per Section 2.1, Standard 2b of the *Standards and Guidelines* (Government of Ontario, 2011). The previously disturbed areas, as confirmed during a Stage 2 property inspection, were mapped and photo documented only in accordance with Section 2.1, Standard 6, and Section 7.8.1, Standards 1a and 1b of the *Standards and Guidelines* (Government of Ontario, 2011).

The remainder of the Study Area comprised the manicured lawns with scattered trees throughout the Study Area, which were assessed by means of a typical test pit survey at 5m intervals. No archaeological resources were observed.

Given the results of the Stage 2 investigation and the identification and documentation of no archaeological resources, **no further archaeological assessment of the Study Area is recommended.**

The Executive Summary highlights key points from the report only; for complete information and findings, the reader should examine the complete report.

Table of Contents

| 1.0 | Project Context 1 |
|-----|--|
| 1. | .1 Development Context |
| 1. | .2 Historical Context |
| | 1.2.1 Post-Contact Indigenous Resources2 |
| | 1.2.2 Euro-Canadian Resources |
| 1. | .3 Archaeological Context5 |
| | 1.3.1 Property Description and Physical Setting5 |
| | 1.3.2 Pre-Contact Indigenous Land Use |
| | Table 1: Cultural Chronology for Stamford Township 6 |
| | 1.3.3 Previous Identified Archaeological Work |
| | Table 2: Registered Archaeological Sites within 1km of the Study Area 6 |
| | 1.3.4 Archaeological Potential7 |
| 2.0 | Field Methods9 |
| 3.0 | Record of Finds10 |
| | Table 3: Inventory of Document Record 10 |
| 4.0 | Analysis and Conclusions11 |
| 5.0 | Recommendations12 |
| 6.0 | Advice on Compliance with Legislation13 |
| 7.0 | Bibliography14 |
| 8.0 | Maps16 |
| | Figure 1: Study Area Location16 |
| | Figure 2: Historic Map Showing Study Area Location17 |
| | Figure 3: Stage 2 Field Methods Map18 |
| | Figure 4: Development Plan19 |
| 9.0 | Images20 |
| 9 | .1 Field Photos |

Project Personnel

| Project Manager: | Michael Pitul, P462 |
|---------------------|------------------------------------|
| Field Director: | Brittanee Mason, R1362 |
| Field Technician: | Jessica Simpson Wyatt Boutilier |
| Report Preparation: | Colin MacKenzie and Tina Ross |
| Mapping: | Colin MacKenzie and Tina Ross |
| Licensee Review: | Garth Grimes, P017 |

Acknowledgments

Generous contributions by Mr. Christopher Adams of Newcastle Communities made this report possible.

1.0 Project Context

1.1 Development Context

Detritus Consulting Ltd. ('Detritus') was retained by Christopher Adams of Newcastle Communities (the 'Proponent') to conduct a Stage 1-2 archaeological assessment on part of Lot 18, in the Geographic Township of Stamford, within the Historical County of Welland, which is now the Regional Municipality of Niagara, Ontario (Figure 1). This assessment was undertaken in advance of future development on the property at 2220 Stanley Avenue, Niagara Falls and the development will span the entire property (the 'Study Area;' Figure 4).

This assessment was triggered by the Provincial Policy Statement ('PPS') that is informed by the *Planning Act* (Government of Ontario, 1990a), which states that decisions affecting planning matters must be consistent with the policies outlined in the larger *Ontario Heritage Act* (Government of Ontario, 1990b). According to Section 2.6.2 of the PPS, "development and site alteration shall not be permitted on lands containing archaeological resources or areas of archaeological potential unless significant archaeological resources have been conserved." To meet this condition, a Stage 1-2 assessment was conducted as part of the application phase of development under archaeological consulting license P462 issued to Mr. Michael Pitul by the Ministry of Citizenship and Multiculturalism ('MCM') and adheres to the archaeological license report requirements under subsection 65 (1) of the *Ontario Heritage Act* (Government of Ontario, 1990b) and the MCM's *Standards and Guidelines for Consultant Archaeologists* ('*Standards and Guidelines*'; Government of Ontario, 2011).

The purpose of a Stage 1 Background Study is to compile all available information about the known and potential archaeological heritage resources within the Study Area and to provide specific direction for the protection, management and/or recovery of these resources. In compliance with the *Standards and Guidelines* (Government of Ontario, 2011), the objectives of the following Stage 1 assessment are as follows:

- To provide information about the Study Area's geography, history, previous archaeological fieldwork and current land conditions;
- to evaluate in detail, the Study Area's archaeological potential which will support recommendations for Stage 2 survey for all or parts of the property; and
- to recommend appropriate strategies for Stage 2 survey.

To meet these objectives Detritus archaeologists employed the following research strategies:

- A review of relevant archaeological, historic and environmental literature pertaining to the Study Area;
- a review of the land use history, including pertinent historic maps; and
- an examination of the Ontario Archaeological Sites Database ('ASDB') to determine the presence of known archaeological sites in and around the Study Area.

The purpose of a Stage 2 Property Assessment is to provide an overview of any archaeological resources within the Study Area; to determine whether any of the resources might be archaeological sites with cultural heritage value or interest ('CHVI'); and to provide specific direction for the protection, management, and/or recovery of these resources. In compliance with the *Standards and Guidelines* (Government of Ontario, 2011), the objectives of the following Stage 2 assessment are as follows:

- To document all archaeological resources within the Study Area;
- to determine whether the Study Area contains archaeological resources requiring further assessment; and
- to recommend appropriate Stage 3 assessment strategies for archaeological sites identified.

The licensee received permission from the Proponent to enter the land and conduct all required archaeological fieldwork activities, including the recovery of artifacts.

1.2 Historical Context

1.2.1 Post-Contact Indigenous Resources

The earliest documented pre-European settlers arrived to the Niagara Peninsula from southwestern Ontario during the 14th century AD, at the peak of Iroquois culture. By 1400, the majority of the region was occupied by an Iroquoian-speaking tribe referred to as the Attawandaran (aka the Atiquandaronk or Attouanderonks), who exploited the fertile land and abundant water sources throughout the region for fishing, hunting and agriculture (Niagara Falls Info, 2022). This moniker was given to the community by the neighbouring Wendat as a slur against their unusual dialect. Those Attawandaran tribes who settled along the Niagara River were referred to as the Onguiaahra (later the Ongiara), which has been loosely translated as one of "the Straight," "the Throat," or "the Thunder of Waters" (Niagara-on-the-Lake, 2016; Niagara-on-the-Lake Realty, 2022). The name 'Neutral' was given to the Attawandaran by French explorers who began arriving in the 17th century. This new designation referred to the community's status as peacekeepers between the warring Huron and Iroquois tribes (Niagara Falls Info, 2022).

The earliest recorded European visit to the Niagara region was undertaken by Étienne Brûlé, an interpreter and guide for Samuel de Champlain. In June 1610, Brûlé requested permission to live among the Algonquin people and to learn their language and customs. In return, Champlain agreed to take on a young Huron named Savignon and to teach him the language and customs of the French. The purpose of this endeavour was to establish good relations with Indigenous communities in advance of future military and colonial enterprises in the area. In 1615, Brûlé joined twelve Huron warriors on a mission to cross enemy territory and seek out the Andaste people, allies of the Huron, to ask for their assistance in an expedition being planned by Champlain (Heidenreich, 1978). It is believed that Brûlé first visited the future site of Niagara-on-the-Lake during this excursion (Niagara-on-the-Lake, 2016). The mission was a success but took much longer than anticipated. Brûlé returned with the Andaste two days too late to help Champlain and the Hurons, who had already been defeated by the Iroquois (Heidenreich, 1978).

Throughout the middle of the 17th century, the Iroquois of the Five Nations sought to expand upon their territory and to monopolise the local fur trade as well as trade between the European markets and the tribes of the western Great Lakes. A series of bloody conflicts followed known as the Beaver Wars, or the French and Iroquois Wars, were contested between the Iroquois and the French with their Huron and other Algonquian-speaking allies of the Great Lakes region. Many communities were destroyed during this protracted conflict including the Huron, Neutral, Erie, Susquehannock, and Shawnee leaving the Iroquois as the dominant group in the region. By 1653 after repeated attacks, the Niagara peninsula and most of Southern Ontario had been vacated. By 1667, all members of the Five Nations had signed a peace treaty with the French and allowed their missionaries to visit their villages (Heidenreich, 1978).

Ten years later, hostilities between the French and the Iroquois resumed after the latter formed an alliance with the British through an agreement known as the Covenant Chain (Heidenreich, 1978). In 1696, an aging Louis de Buade, Comte de Frontenac et de Palluau, the Governor General of New France, rallied the Algonquin forces and drove the Iroquois out of the territories north of Lake Erie, as well as those to the west of present-day Cleveland, Ohio. A second treaty was concluded between the French and the Iroquois in 1701, after which the Iroquois remained mostly neutral (Jamieson, 1992; Noble, 1978).

Throughout the late 17th and early 18th centuries, various Iroquoian-speaking communities had been migrating into southern Ontario from New York State. In 1722, the Five Nations adopted the Tuscarora in New York becoming the Six Nations (Pendergast, 1995). This period also marks the arrival of the Mississaugas into Southern Ontario and, in particular, the watersheds of the lower Great Lakes (Konrad, 1981; Schmalz, 1991). The oral traditions of the Mississaugas, as told by Chief Robert Paudash suggest that the Mississaugas defeated the Mohawk nation, who retreated to their homeland south of Lake Ontario. Following this conflict, a peace treaty was negotiated and, at the end of the 17th century, the Mississaugas settled permanently in Southern Ontario (Praxis Research Associates, n.d.). Around this same time, members of the Three Fires Confederacy (the Chippewa, Ottawa, and Potawatomi) began immigrating from Ohio and Michigan into southwestern Ontario (Feest & Feest, 1978).

The Study Area first enters the Euro-Canadian historic record on May 9th, 1781, as part of the Niagara Treaty No. 381 with the Mississauga and Chippewa (Morris, 1943). This treaty involved the surrender of,

...all that certain tract of land situated on the west side of the said strait or river, leading from Lake Erie to Lake Ontario, beginning at a large white oak tree, forked six feet from the ground, on the bank of the said Lake Ontario, at the distance of four English miles measured in a straight line, from the West side of the bank of the said straight, opposite to the Fort Niagara and extending from thence by a southerly course to the Chipeweigh River, at the distance of four miles on a direct line from where the said river falls into the said strait about the great Fall of Niagara or such a line as will pass at four miles west of the said Fall in its course to the said river and running from thence by a southeasterly course to the northern bank of Lake Erie at the distance of four miles on a straight line, westerly from the Post called Fort Erie, thence easterly along the said Lake by the said Post, and northerly up the west side of the said strait to the said lake Ontario, thence westerly to the place of beginning.

Morris, 1943, pp. 15-16

Throughout southern Ontario, the size and nature of the pre-contact settlements and the subsequent spread and distribution of Indigenous material culture began to shift with the establishment of European settlers. By 1834 it was accepted by the Crown that losses of portions of the Haldimand Tract to Euro-Canadian settlers were too numerous for all lands to be returned. Lands in the Lower Grand River area were surrendered by the Six Nations to the British Government in 1832, at which point most Six Nations people moved into Tuscarora Township in Brant County and a narrow portion of Oneida Township (Page, The Illustrated Historical Atlas of the County of Haldimand, Ontario, 1879; Tanner, 1987; Weaver, 1978). Following the population decline and the surrender of most of their lands along the Credit River, the Mississaugas were given 6000 acres of land on the Six Nations Reserve, establishing the Mississaugas of New Credit First Nation, now the Mississaugas of the Credit First Nation, in 1847 (Smith, 2022).

Despite the encroachment of European settlers on previously established Indigenous territories, "written accounts of material life and livelihood, the correlation of historically recorded villages to their archaeological manifestations, and the similarities of those sites to more ancient sites have revealed an antiquity to documented cultural expressions that confirms a deep historical continuity to Iroquoian systems of ideology and thought" (Ferris, 2009, p. 114). As Ferris observes, despite the arrival of a competing culture, First Nations communities throughout Southern Ontario have left behind archaeologically significant resources that demonstrate continuity with their pre-contact predecessors, even if they have not been recorded extensively in historical Euro-Canadian documentation.

1.2.2 Euro-Canadian Resources

The current Study Area is located on part of Lot 18, in the Geographic Township of Stamford, within the Historical County of Welland, now the Regional Municipality of Niagara, Ontario.

In 1763, the Treaty of Paris brought an end to the Seven Years' War, contested between the British, the French, and their respective allies. Under the Royal Proclamation of 1763, the large stretch of land from Labrador in the east, moving southeast through the Saint Lawrence River Valley to the Great Lakes and on to the confluence of the Ohio and Mississippi Rivers became the British Province of Québec (Niagara Historical Society and Museum, 2008).

On July 24, 1788, Sir Guy Carleton, the Governor-General of British North America, divided the Province of Québec into the administrative districts of Hesse, Nassau, Mecklenburg, and Lunenburg (Archives of Ontario, 2012-2024). Further change came in December 1791 when the former Province of Québec was rearranged into Upper Canada and Lower Canada under the provisions of the Constitutional Act. Colonel John Graves Simcoe was appointed as LieutenantGovernor of Upper Canada and he spearheaded several initiatives to populate the province including the establishment of shoreline communities with effective transportation links between them (Coyne, 1895).

In July 1792, Simcoe divided Upper Canada into 19 counties, including Welland County, stretching from Essex in the west to Glengarry in the east. Each new county was named after a county in England or Scotland; the constituent townships were then given the names of the corresponding townships from each original British county (Powell & Coffman, 1956).

Later that year, the four districts originally established in 1788 were renamed the Western, Home, Midland, and Eastern Districts. As population levels in Upper Canada increased, smaller and more manageable administrative bodies were needed resulting in the establishment of many new counties and townships. As part of this realignment, the boundaries of the Home and Western Districts were shifted and the London and Niagara Districts were established. Under this new territorial arrangement, the Study Area became part of the Niagara District (Archives of Ontario, 2012-2024). In 1845, after years of increasing settlement that began after the War of 1812, the southern portion of Lincoln County was severed to form Welland County, of which Stamford Township was a part. The two counties would be amalgamated once again in 1970 to form the Regional Municipality of Niagara.

The Township of Stamford was first surveyed in 1776 and was the second township to be surveyed within Welland County. It was originally referred to as Township #2 or Mount Dorchester, after Sir Guy Dorchester, the Governor for the Province of Québec from 1768 to 1778 and again between 1785 and 1795. The initial survey covered a portion of the county adjacent to the west side of the Niagara River for a distance of 12 miles (Page, The Illustrated Historical Atlas of the Counties of Lincoln and Welland, 1876). This area was initially granted to United Empire Loyalists, primarily from New York State, as compensation for losses suffered during the American Revolutionary War. Stamford Village was founded in 1783 and was the largest community within the township, although it received no official status. The name derived from Stamford Village in Delaware County, New York State, from which many of the settlers had arrived (Berketa, 2017).

A second survey was completed in 1787, following the Revolutionary War, at which time the township was renamed Stamford Township by John Graves Simcoe, the first Lieutenant Governor of Upper Canada. As part of this survey, the first meeting house was constructed in Stamford Village next to a local cemetery referred to by the locals as God's Half Acre. In 1844, this meeting house would become the Stamford Presbyterian Church, the first Presbyterian Church in Upper Canada. Lots along the river were among the first to be granted in the 1780s and 1790s as Governor Simcoe sought to develop the area quickly in the tense atmosphere between the Revolutionary War and the War of 1812. After the land near the Niagara River and Niagara Falls was divided up, farmsteads were situated as far from the river as possible (Berketa, 2017).

The *Illustrated Historical Atlas of the Counties of Lincoln and Welland ('Historical Atlas')*, demonstrates the extent to which Stamford Township had been settled by 1876 (Page, The Illustrated Historical Atlas of the Counties of Lincoln and Welland, 1876). Landowners are listed for most of the lots within the township, many of which had been subdivided multiple times into smaller parcels to accommodate an increasing population throughout the late 19th century. Structures and orchards are prevalent throughout the township, almost all of which front early roads and waterways, especially the Niagara and Welland River.

According to the *Historical Atlas* map of Stamford Township, Lot 18 is divided at a diagonal by Portage Road and the Study Area is located in the northwestern portion of the lot to the north of Portage Road. The northern corner of the lot is owned mostly by William Parker, but a small portion is owned by M. Scott who also owns a portion of Lot 3 to the north. There are no structures or orchards depicted within the Lot 18. The Canadian Southern Railroad passes the Study Area approximately 500m to the southwest. Beyond the railroad, the early community of Stamford is located. Looking further afield, the Town of Clifton is depicted to the south where it is located next to the Niagara River which forms the eastern boundary of Stamford Township running north to south. Significant and detailed landowner information is available on the current *Historical Atlas* map of Stamford Township; however, it must be recognized that historical county atlases were funded by subscriptions fees and were produced primarily to identify factories, offices, residences, and landholdings of subscribers. Landowners who did not subscribe were not always listed on the maps (Caston, 1997). Moreover, associated structures were not necessarily depicted or placed accurately (Gentilcore & Head, 1984).

1.3 Archaeological Context

1.3.1 Property Description and Physical Setting

The Study Area comprises an irregular-shaped parcel that fronts onto Stanley Road and measures approximately 0.3ha. The Study Area is bound by Stanley Avenue to the west, a hydro corridor to the north, and residential properties to the south and east. At the time of assessment, the Study Area included a single residential property fronting on Stanley Avenue, featuring manicured lawns with scattered trees, an asphalt driveway, concrete parking area, and house with attached wooden deck. (Figure 3).

The majority of the region surrounding the Study Area has been subject to European-style agricultural practices for over 100 years, having been settled by Euro-Canadian farmers by the mid-19th century. Much of the region today continues to be used for agricultural purposes.

The Study Area is located within Haldimand Clay Plain physiographic region (Chapman & Putnam, 1984). During pre-contact and early contact times, this area comprised a mixture of deciduous trees and open areas. In the early 19th century, Euro-Canadian settlers began to clear the forests for agricultural purposes, which have been ongoing in the vicinity of the Study Area for over 100 years.

Haldimand Clay is slowly permeable, imperfectly drained with medium to high water-holding capacities. Surface runoff is usually rapid, but water retention of the clayey soils can cause it to be droughty during dry periods (Kingston & Presant, 1989). According to Chapman and Putnam,

...although it was all submerged in Lake Warren, the till is not all buried by stratified clay; it comes to the surface generally in low morainic ridges in the north. In fact, there is in that area a confused intermixture of stratified clay and till. The northern part has more relief than the southern part where the typically level lake plains occur.

Chapman & Putnam, 1984, p. 156

Huffman and Dumanski add that the soil within the region is suitable for corn and soybeans in rotation with cereal grains as well as alfalfa and clover (Huffman & Dumanski, 1986).

The Niagara Region as a whole is located within the Deciduous Forest Region of Canada and contains tree species which are typical of the more northern Great Lakes-St. Lawrence Biotic zone, such as beech, sugar maple, white elm, basswood, white oak, and butternut (MacDonald & Cooper, 1997). During pre-contact and early contact times, the land in the vicinity of the Study Area comprised a mixture of hardwood trees such as sugar maple, beech, oak, and cherry. This pattern of forest cover is characteristic of areas of clay soil within the Maple-Hemlock Section of the Great Lakes-St. Lawrence Forest Province-Cool Temperate Division (McAndrews & Manville, 1987). In the early 19th, Euro-Canadian settlers began to clear the forests for agricultural purposes.

The closest source of potable water is a hydro-electric reservoir 175m in the northeastern direction of the Study Area, however, this water source is the result of modern civil engineering undertakings. The closest known natural potable water source is a tributary of the Niagara River located approximately 230m to the southeast of the Study Area. This Niagara River itself is located within 2km to the east at its closest point to the Study Area.

1.3.2 Pre-Contact Indigenous Land Use

This portion of southern Ontario was occupied by people as far back as 11,000 years ago as the glaciers retreated. For the majority of this time, people were practicing hunter-gatherer lifestyles with a gradual move towards more extensive farming practices. Table 1 provides a general outline of the cultural chronology of Stamford Township (Ellis & Ferris, 1990).

| Time Period | Cultural Period | Comments |
|----------------------------------|-------------------------------------|--|
| 9500–7000 BC | Paleo Indian | first human occupation hunters of caribou and other extinct Pleistocene game nomadic, small band society |
| 7500–1000 BC | Archaic | ceremonial burials increasing trade network hunter-gatherers |
| 1000–400 BC | Early Woodland | large and small camps spring congregation/fall dispersal introduction of pottery |
| 400 BC–AD 800 Middle Woodland | | kinship based political system incipient horticulture long distance trade network |
| AD 800–1300 | Early Iroquoian (Late Woodland) | limited agriculture developing hamlets and villages |
| AD 1300–1400 | Middle Iroquoian (Late Woodland) | shift to agriculture complete increasing political complexity large, palisaded villages |
| AD 1400–1650 | Late Iroquoian | regional warfare and political/tribal alliances destruction of Huron and Neutral |

Table 1: Cultural Chronology for Stamford Township

1.3.3 Previous Identified Archaeological Work

In order to compile an inventory of archaeological resources, the registered archaeological site records kept by the MCM were consulted. In Ontario, information concerning archaeological sites stored in the ASDB (Government of Ontario, n.d.) is maintained by the MCM. This database contains archaeological sites registered according to the Borden system. Under the Borden system, Canada is divided into grid blocks based on latitude and longitude. A Borden Block is approximately 13 kilometres ('km') east to west and approximately 18.5km north to south. Each Borden Block is referenced by a four-letter designator and sites within a block are numbered sequentially as they are found. The Study Area lies within block AgGs.

Information concerning specific site locations is protected by provincial policy and is not fully subject to the *Freedom of Information and Protection of Privacy Act* (Government of Ontario, 1990c). The release of such information in the past has led to looting or various forms of illegally conducted site destruction. Confidentiality extends to all media capable of conveying location, including maps, drawings, or textual descriptions of a site location. The MCM will provide information concerning site location to the party or an agent of the party holding title to a property, or to a licensed archaeologist with relevant cultural resource management interests.

According to the ASDB, thirteen archaeological sites have been registered within a 1km radius of the Study Area (Table 2). Four are pre-contact Indigenous sites, six are Euro-Canadian sites, and three are multi-component sites.

| Borden Number | Site Name | Time Period | Affinity | Site Type |
|------------------|------------|-----------------|---------------|-----------|
| AgGs-454 | Location 4 | Pre-Contact | Indigenous | findspot |
| AgGs-453 | Location 2 | Post-Contact | Euro-Canadian | midden |
| AgGs-452 | Location 1 | Woodland, Early | Indigenous | findspot |

Table 2: Registered Archaeological Sites within 1km of the Study Area

| Borden Number | Site Name | Time Period | Affinity | Site Type |
|------------------|---------------------------|----------------------------------|-------------------------------|----------------------|
| AgGs-45 | Mountaingate Estates 8 | Post-Contact, Woodland, Early | Indigenous, Euro- Canadian | Unknown, findspot |
| AgGs-44 | Mountaingate Estates 7 | Post-Contact | Euro-Canadian | Unknown |
| AgGs-43 | Mountaingate Estates 6 | Post-Contact, Pre- Contact | Indigenous, Euro- Canadian | findspot |
| AgGs-42 | Mountaingate Estates 5 | Post-Contact | Euro-Canadian | Unknown |
| AgGs-41 | Mountaingate Estates 4 | Post-Contact | Euro-Canadian | Unknown |
| AgGs-40 | Mountaingate Estates 3 | Pre-Contact | Indigenous | findspot, scatter |
| AgGs-39 | Mountaingate Estates 2 | Post-Contact | Euro-Canadian | Unknown |
| AgGs-38 | Mountaingate Estates 1 | Archaic, Early, Post- Contact | Indigenous, Euro- Canadian | scatter |
| AgGs-324 | | Post-Contact | Euro-Canadian | Unknown |
| AgGs-2 | St David's Ossuary | Woodland, Late | Indigenous | ossuary |

Stage 1-2 Archaeological Assessment, 2220 Stanley Avenue, Niagara Falls

To the best of Detritus' knowledge, no other assessments have been conducted adjacent to the Study Area, and no sites are registered within 50m of the Study Area.

1.3.4 Archaeological Potential

Detritus applied archaeological potential criteria commonly used by the MCM to determine areas of archaeological potential within the Study Area. According to Section 1.3.1 of the *Standards and Guidelines* (Government of Ontario, 2011), these variables include proximity to previously identified archaeological sites, distance to various types of water sources, soil texture and drainage, glacial geomorphology, elevated topography, and the general topographic variability of the area.

Distance to modern or ancient water sources is generally accepted as the most important determinant of past human settlement patterns and, when considered alone, may result in a determination of archaeological potential. However, any combination of two or more other criteria, such as well-drained soils or topographic variability, may also indicate archaeological potential. When evaluating distance to water it is important to distinguish between water and shoreline, as well as natural and artificial water sources, as these features affect site locations and types to varying degrees. As per Section 1.3.1 of the *Standards and Guidelines* (Government of Ontario, 2011), water sources may be categorized in the following manner:

- Primary water sources, lakes, rivers, streams, creeks;
- secondary water sources, intermittent streams and creeks, springs, marshes and swamps;
- past water sources, glacial lake shorelines, relic river or stream channels, cobble beaches, shorelines of drained lakes or marshes; and
- accessible or inaccessible shorelines, high bluffs, swamp or marshy lake edges, sandbars stretching into marsh.

As was discussed above, the closest source of potable water is a hydro-electric reservoir 175m in the northeastern direction of the Study Area, however, this water source is the result of modern civil engineering undertakings. The closest known natural potable water source is a tributary of the Niagara River located approximately 230m to the southeast of the Study Area. This Niagara River itself is located within 2km to the east at its closest point to the Study Area.

Soil texture is also an important determinant of past settlement, usually in combination with other factors such as topography. The Study Area is situated within the Haldimand Clay Plain physiographic region. As was discussed earlier, the soils within this region are imperfectly drained, but suitable for pre-contact and post contact Indigenous agricultural. Considering also the length of occupation of Stamford Township prior to the arrival of Euro-Canadian settlers, as

evidenced by the four pre-contact Indigenous sites and three multi-component sites registered within 1km, the pre-contact and post-contact Indigenous archaeological potential of the Study Area is judged to be moderate to high.

For Euro-Canadian sites, archaeological potential can be extended to areas of early Euro-Canadian settlement, including places of military or pioneer settlements; early transportation routes; and properties listed on the municipal register or designated under the *Ontario Heritage Act* (Government of Ontario, 1990b) or property that local histories or informants have identified with possible historical events. The *Historical Atlas* from 1876 shows the Study Area in close proximity to historical infrastructure, including the Canada Southern Railroad. Considering the location of the Study Area near to the early community of Stamford, as well as the six post-contact Euro-Canadian and three multi-component sites registered within 1km, the potential for postcontact Euro-Canadian archaeological resources is judged to be moderate to high. Additionally, Detritus reviewed the *Niagara Region Archaeological Management Plan* (Niagara Region, 2021) which indicates that portions of the Study Area retain archaeological potential.

Finally, despite the factors mentioned above, extensive land disturbance can eradicate archaeological potential within a Study Area, as outlined in Section 1.3.2 of the *Standards and Guidelines* (Government of Ontario, 2011). Aerial imagery identified a possible disturbance area within the Study Area in the form of an asphalt driveway, concrete parking area, and house with attached wooden deck. It is recommended that these potential disturbances be subject to a Stage 2 property inspection to confirm the limits of the disturbance. Detritus determined that the remainder of the Study Area, including the manicured lawns with scattered trees, demonstrated the potential for the recovery of pre-contact Indigenous, post-contact Indigenous, and Euro-Canadian archaeological resources, and were recommended for Stage 2 assessment.

2.0 Field Methods

The Stage 2 assessment of the Study Area was conducted on July 4th, 2024, under archaeological consulting license P462 issued to Mr. Michael Pitul by the MCM. The limits of the Study Area were established in the field using a georeferenced shapefile produced using QGIS and uploaded to a hand-held GPS device running Qfield. Buried utility locates were obtained prior to initiating fieldwork.

During the Stage 2 assessment conditions were excellent and at no time were the field, weather, or lighting conditions detrimental to the recovery of archaeological material as per Section 2.1, Standard 3 of the *Standards and Guidelines* (Government of Ontario, 2011). The weather during the assessment was sunny and 23°Celsius and the soil was dry and screened easily. Photos 1 to 9 demonstrate the land conditions at the time of the survey throughout the Study Area, including areas that met the requirements for a Stage 2 archaeological assessment, as per Section 7.8.6, Standards 1a of the *Standards and Guidelines* (Government of Ontario, 2011). Figure 3 illustrates the Stage 2 assessment methods, as well as photograph locations and directions all in relation to the proposed development of the Study Area.

The Stage 2 field assessment began with a property inspection conducted as per Section 2.1.8, of the *Standards and Guidelines* (Government of Ontario, 2011). According to the results of this inspection, approximately 10.05% of the Study Area comprised the possible disturbance areas identified on the current aerial imagery (see Section 1.3.4 above). The disturbed areas, which included an asphalt driveway, concrete parking area, and house with attached wooden deck, were evaluated as having no potential based on the identification of extensive and deep land alteration that has severely damaged the integrity of archaeological resources, as per Section 2.1, Standard 2b of the *Standards and Guidelines* (Government of Ontario, 2011). The areas of previous disturbance observed within the Study Area were mapped and photo documented in accordance with Section 2.1, Standard 6 and Section 7.8.1, Standard 1b of the *Standards and Guidelines* (Government of Ontario, 2011).

Approximately 89.95% (0.27ha) of the Study Area comprised the manicured lawns with scattered trees that was deemed inaccessible to ploughing. These areas were subject to a typical test pit survey at five-metre intervals in accordance with Section 2.1.2 of the *Standards and Guidelines* (Government of Ontario, 2011; Photos 1 to 7, and 9) The test pit survey was conducted to within 1m of the built structures or until test pits show evidence of recent ground disturbance, as per Section 2.1.2, Standard 4 of the *Standards and Guidelines* (Government of Ontario, 2011). Each test pit was at least 30 centimetres ('cm') in diameter and excavated 5cm into sterile subsoil as per Section 2.1.2, Standards 5 and 6 of the *Standards and Guidelines* (Government of Ontario, 2011). The soils were then examined for stratigraphy, cultural features, or evidence of fill.

The test pits ranged in total depth from 26cm to 33cm and featured a single brown sandy soil layer (topsoil) above the light brown and orange sandy subsoil (Photos 9 to 11). Considering that each test pit was excavated 5cm into sterile subsoil, the observed topsoil layer ranged in depth from 21cm to 28cm. All soil was checked for stratigraphy and screened through six-millimetre mesh hardware cloth to facilitate the recovery of small artifacts, and then the screened material used to backfill the pit as per Section 2.1.2, Standards 7 and 9 of the *Standards and Guidelines* (Government of Ontario, 2011).

No artifacts were encountered during the test pit survey; therefore, no further survey methods were employed.

3.0 Record of Finds

The Stage 2 archaeological assessment was conducted employing the methods described in Section 2.0. An inventory of the documentary record generated by fieldwork is provided in Table 3 below.

Table 3: Inventory of Document Record

| Document Type | Current Location | Additional Comments |
|---------------------------------|------------------|----------------------------------|
| 1 Page of Field Notes | Detritus office | Stored digitally in project file |
| 1 Map provided by the Proponent | Detritus office | Stored digitally in project file |
| 1 Field Maps | Detritus office | Stored digitally in project file |
| 11 Digital Photographs | Detritus office | Stored digitally in project file |

No archaeological resources were identified within the Study Area during the Stage 2 assessment; therefore, no artifacts were collected. As a result, no storage arrangements were required.

4.0 Analysis and Conclusions

Detritus was retained by the Proponent to conduct a Stage 1-2 archaeological assessment in advance of future development on the property at 2220 Stanley Road, Niagara Falls.

The Stage 1 background research indicated that portions of the Study Area exhibited moderate to high potential for the identification and recovery of archaeological resources. This research also indicated that the Study Area is located within an area of archaeological potential, as indicated by the *Niagara Region Archaeological Management Plan* (Niagara Region, 2023). Therefore, a Stage 2 Property Assessment was recommended for the Study Area.

The subsequent Stage 2 field assessment of the Study Area was conducted on July 4^h, 2024. This investigation began with a property inspection, conducted according to Section 2.1.8, which is informed by Section 1.2 of the *Standards and Guidelines* (Government of Ontario, 2011). The inspection revealed that the asphalt driveway, concrete parking area, and house with attached wooden deck retained no, or low, archaeological potential based on the identification of extensive and deep land alteration that has severely damaged the integrity of archaeological resources as per Section 2.1, Standard 2b of the *Standards and Guidelines* (Government of Ontario, 2011). The previously disturbed, as confirmed during a Stage 2 property inspection, were mapped and photo documented only in accordance with Section 2.1, Standard 6, and Section 7.8.1, Standards 1a and 1b of the *Standards and Guidelines* (Government of Ontario, 2011).

The remainder of the Study Area comprised the manicured lawns with scattered trees throughout the Study Area, which were assessed by means of a typical test pit survey at 5m intervals. No archaeological resources were observed.

5.0 Recommendations

Given the results of the Stage 2 investigation and the identification and documentation of no archaeological resources, **no further archaeological assessment of the Study Area is recommended.**

6.0 Advice on Compliance with Legislation

This report is submitted to the Minister Citizenship and Multiculturalism as a condition of licensing in accordance with Part VI of the *Ontario Heritage Act*, R.S.O. 1990, c 0.18. The report is reviewed to ensure that it complies with the standards and guidelines that are issued by the Minister, and that the archaeological fieldwork and report recommendations ensure the conservation, protection and preservation of the cultural heritage of Ontario. When all matters relating to archaeological sites within the project area of a development proposal have been addressed to the satisfaction of the Ministry of Citizenship and Multiculturalism, a letter will be issued by the ministry stating that there are no further concerns with regard to alterations to archaeological sites by the proposed development.

It is an offence under Sections 48 and 69 of the *Ontario Heritage Act* for any party other than a licensed archaeologist to make any alteration to a known archaeological site or to remove any artifact or other physical evidence of past human use or activity from the site, until such time as a licensed archaeologist has completed archaeological fieldwork on the site, submitted a report to the Minister stating that the site has no further cultural heritage value or interest , and the report has been filed in the Ontario Public Register of Archaeology Reports referred to in Section 65.1 of the *Ontario Heritage Act*.

Should previously undocumented archaeological resources be discovered, they may be a new archaeological site and therefore subject to Section 48 (1) of the *Ontario Heritage Act*. The proponent or person discovering the archaeological resources must cease alteration of the site immediately and engage a licensed consultant archaeologist to carry out archaeological fieldwork, in compliance with Section 48 (1) of the *Ontario Heritage Act*.

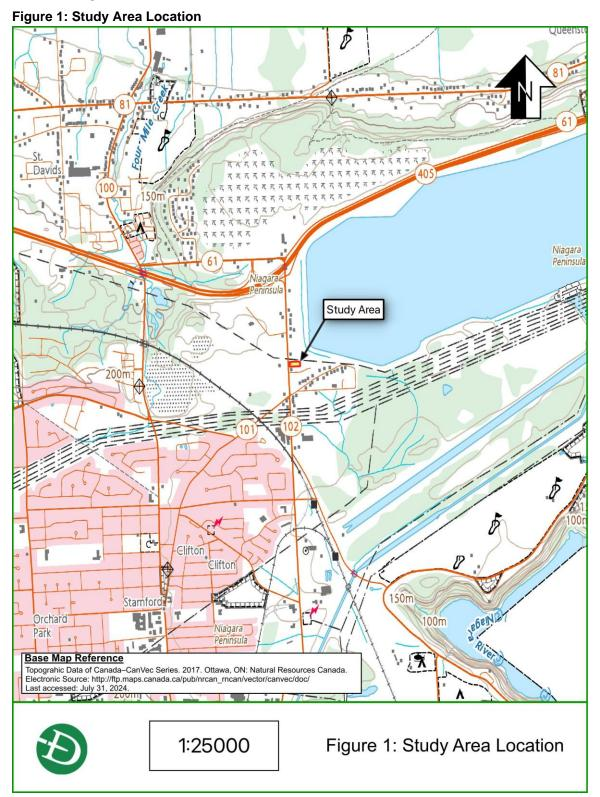
The *Cemeteries Act*, R.S.O. 1990 c. C.4 and the *Funeral, Burial and Cremation Services Act*, 2002, S.O. 2002, c.33 (when proclaimed in force) require that any person discovering human remains must notify the police or coroner and the Registrar of Cemeteries at the Ministry of Consumer Services.

7.0 Bibliography

- Archives of Ontario. (2012-2024). *The Evolution of the District and County System, 1788-1899*. Retrieved July 24, 2024, from http://www.archives.gov.on.ca/en/maps/ontariodistricts.aspx
- Berketa, R. (2017). *Niagara Falls: Tale of Two Cities*. Retrieved 03 4, 2020, from http://www.niagarafrontier.com/niagarafallscity.html
- Caston, W. A. (1997). Evolution in the Mapping of Southern Ontario and Wellington County. *Wellington County History*, *10*, 91-106.
- Chapman, L. J., & Putnam, D. F. (1984). *The Physiography of Southern Ontario. Ontario Geological Survey. Special Volume 2* (3rd ed.). Toronto: Ontario Ministry of Natural Resources.
- Coyne, J. H. (1895). The Country of Neutrals (As Far as Comprised in the County of Elgin): From Champlain to Talbot. St. Thomas: The St. Thomas Print.
- Ellis, C. J., & Ferris, N. (1990). *The Archaeology of Southern Ontario to A.D. 1650. Occasional Publication No. 5.* London: Ontario Archaeology Society, London Chapter.
- Feest, C. F., & Feest, J. E. (1978). Ottawa. In B. G. Trigger (Ed.), *Handbook of North American Indians* (Vol. 15: Northeast, pp. 772-786). Washington: Smithsonian Institute.
- Ferris, N. (2009). *The Archaeology of Native-Lived Colonialism: Challenging History in the Great Lakes*. Tucson: University of Arizona.
- Gentilcore, L. R., & Head, G. (1984). *Ontario's History in Maps*. Toronto: University of Toronto Press.
- Government of Ontario. (1990a). *Ontario Planning Act, R.S.O. 1990, CHAPTER P. 13. Last Amendment: 2024, c. 18, Sched. 5.* Retrieved July 3, 2024, from https://www.ontario.ca/laws/statute/90p13
- Government of Ontario. (1990b). *Ontario Heritage Act, R.S.O. 1990, CHAPTER O.18. Last amendment: 2024, c. 18, Sched. 2.* Retrieved July 3, 2024, from https://www.ontario.ca/laws/statute/90018
- Government of Ontario. (1990c). *Freedom of Information and Protection of Privacy Act, R.S.O.* 1990, *CHAPTER F.31. Last amendment: 2023, c. 21, Sched. 10, s. 13.* Retrieved July 3, 2024, from https://www.ontario.ca/laws/statute/90f31
- Government of Ontario. (2002). *Funeral, Burial and Cremation Services Act, S.O. 2002, c33. Last amendment: 2021, c. 4, Sched. 6, s. 49.* Retrieved July 3, 2024, from https://www.ontario.ca/laws/statute/02f33
- Government of Ontario. (2011). *Standards and Guidelines for Consultant Archaeologists*. Toronto: Ministry of Citizenship and Multiculturalism.
- Government of Ontario. (n.d.). Archaeological Sites Database Files. Ministry of Citizenship and Multiculturalism.
- Heidenreich, C. (1978). Huron. In B. G. Trigger (Ed.), *Handbook of North American Indians* (Vol. 15: Northeast, pp. 368-88). Washington: Smithsonian Institute.
- Huffman, E., & Dumanski, J. (1986). Agricultural Land Use Systems in the Regional Municipality of Niagara. Ottawa: Land Resource Research Institute.
- Jamieson, S. M. (1992). Regional Interaction and Ontario Iroquois Evolution. *Canadian Journal* of Archaeology, 16, 70–88.
- Kingston, M. S., & Presant, E. W. (1989). *The Soils of the Regional Municipality of Niagara* (Vol. 2). Guelph: Ontario Institute of Pedology.

- Konrad, V. (1981). An Iroquois Frontier: the North Shore of Lake Ontario During the Late Seventeenth Century. *Journal of Historical Geography*, 7(2), 129-144.
- MacDonald, R., & Cooper, M. S. (1997). Environmental Context. In R. F. Williamson, & R. I. MacDonald (Ed.), The Shadow of the Bridge—The Archaeology of the Peace Bridge Site (AfGr-9), 1994–1996 Investigations. Occasional Publications. 1. Toronto: Archaeological Services, Inc.
- McAndrews, J. H., & Manville, G. C. (1987). Descriptions of Ecological Regions. In R. C. Harris (Ed.), *Historical Atlas of Canada from the Beginning to 1800*. Toronto: University of Toronto Press.
- Morris, J. L. (1943). Indians of Ontario (1964 reprint). Ontario Department of Lands and Forests.
- Niagara Falls Info. (2022). *Native American Settlement in Niagara*. Retrieved August 2022, from https://www.niagarafallsinfo.com/niagara-falls-history/niagara-falls-municipal-history/the-chronicles-of-settlement-in-niagara/native-american-settlement-in-niagara/
- Niagara Historical Society and Museum. (2008). *Our Glory, A Brief History of Niagara-on-the-Lake*. Niagara-on-the-Lake: Niagara Historical Society and Museum.
- Niagara Region. (2023). New Niagara Official Plan: Niagara Region Archaeological Management Plan. Niagara Region.
- Niagara-on-the-Lake. (2016). *Queen-Picton Streets Heritage Conservation District Expansion* Study (Second Draft).
- Noble, W. (1978). The Neutral Indians. In Essays in Northeastern Anthropology in Memory of Marian E. White, Occasional Publications. In W. Englebrecht, & G. Donald (Ed.), *Northeastern Anthropology 5* (pp. 152-164). Rindge, NH: Department of Anthropology, Franklin Pierce College.
- Page, H. R. (1876). *The Illustrated Historical Atlas of the Counties of Lincoln and Welland*. Toronto: H. R. Page & Co.
- Page, H. R. (1879). *The Illustrated Historical Atlas of the County of Haldimand, Ontario.* Toronto: H. R. Page & Co.
- Pendergast, J. (1995). The Identity of Jacques Cartier's Stadaconans and Hochelagans: The Huron-Iroquois Option. In A. Bekerman, & G. Warrick (Ed.), Origins of the People of the Longhouse: Proceedings of the 21st Annual Symposium of the Ontario Archaeological Society (pp. 106-118). Ontario Archaeological Society.
- Powell, J. R., & Coffman, F. (1956). *Lincoln County, 1856–1956*. St. Catharines: Lincoln County Council.
- Praxis Research Associates. (n.d.). *The History of the Mississaugas of the New Credit First Nation*. Hagersville: Lands, Research, and Membership, Mississaugas of the New Credit First Nation.
- Schmalz, P. S. (1991). The Ojibwa of Southern Ontario. Toronto: University of Toronto Press.
- Smith, D. (2022). Their Century and a Half on the Credit: The Mississaugas. In F. Dieterman (Ed.), *Mississauga: The First 10,000 Years* (pp. 107-122). Mississauga: Eastendbooks.
- Tanner, H. (Ed.). (1987). *Atlas of Great Lakes Indian History*. Norman: University of Oklahoma Press.
- Weaver, S. (1978). Six Nations of the Grand River, Ontario. In B. Trigger (Ed.), Handbook of North American Indians (Vol. 15: Northeast, pp. 525-536). Washington: Smithsonian Institute Press.

8.0 Maps



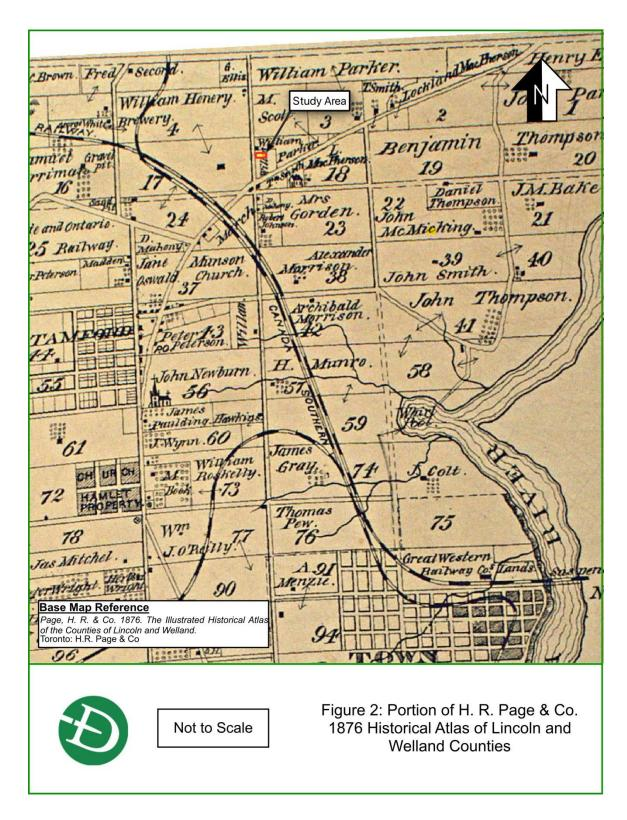
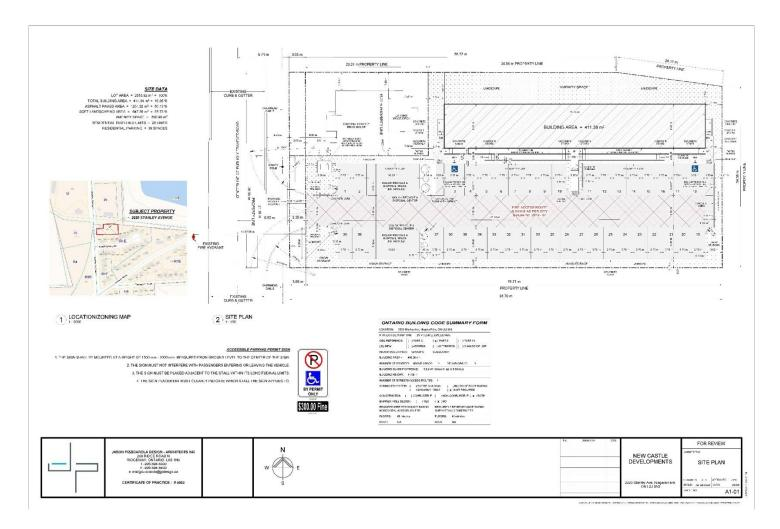


Figure 2: Historic Map Showing Study Area Location

Figure 3: Stage 2 Field Methods Map



Figure 4: Development Plan



9.0 Images

9.1 Field Photos

Photo 1: Manicured Lawn, Test Pit Surveyed at 5m Intervals, northwest corner looking east



Photo 3: Manicured Lawn, Test Pit Surveyed at 5m Intervals, southeastern corner looking east

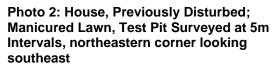




Photo 4: House, Previously Disturbed; Manicured Lawn, Test Pit Surveyed at 5m Intervals, looking north





Photo 5: Manicured Lawn, Test Pit Surveyed at 5m Intervals, southeast corner looking north



Photo 7: Manicured Lawn, Test Pit Surveyed at 5m Intervals, northeast corner looking west

Photo 6: Manicured Lawn, Test Pit Surveyed at 5m Intervals, southeastern corner looking northwest



Photo 8: House, Previously Disturbed, looking southwest



Photo 9: Manicured Lawn, Test Pit Surveyed at 5m Intervals, looking southwest



Photo 10: Sample Test Pit; Brown sandy topsoil, Light brown/orange sandy subsoil





Photo 11: Sample Test Pit; Brown sandy topsoil, Light brown/orange sandy subsoil

Photo 12: Sample Test Pit; Brown sandy topsoil, Light brown/orange sandy subsoil



